

GI/LID Implementation in CT: Status & Forecast

NOAA Green Infrastructure Workshop May 23, 2017

David Dickson
University of Connecticut
Dept. of Extension
Center for Land Use Education & Research
david.dickson@uconn.edu



Today's Agenda:



- State of LID
 - regulations/policies
 - obstacles/barriers
- LID Forecast







COLLEGE OF AGRICULTURE, MEALTH AND NATURAL RESOURCES ...to provide information and assistance to land use decision

...to provide information and assistance to land use decision makers and other audiences in support of better land use decisions, healthier natural resources, and more resilient communities.



CLEAR Program Areas



Water



Land Use & Climate Resiliency



Geospatial Tools & Training



STEM Education & Local Conservation

- Applied research
- Geospatial technology
- Extension outreach



CLEAR Program Areas



Water




Land Use & Climate Resiliency



Geospatial Tools & Training



Secondary School STEM



- NEMO Program: MS4 support
- Rain garden training & smartphone app
- LID on campus



Today's Agenda:



- State of LID
 - regulations/policies
 - obstacles/barriers
- LID Forecast



State of LID Research

\$1.90 v



The State of Low Impact Development in Connecticut

A story map by Manon Lefèvre, David Dickson, Chet Arnold, and Kerrin Kinnear

This stary map present the findings of a review of 85 Connection manifoldines like impact development policies, included in Plano of Conservation and Development, Policies, included in Plano of Conservation and Development, Paring and Subdivision insplations, and stormwise and LED design manifolds. Our goal is not selfy to those a Valgidiar of UD throughout the State, but so provide a resource for manifoldsides hoping to incorporate more law impact development.

Low impact development (LID), also increasingly referred to as green infrastructure or green stormwader infrastructure, is designed to neckable magazitie impacts of medition of weldowness on new weater resources. The goal of LID is to preserve the prodomopment hydrology of a site, more away from conventional underground fixunger systems, perserve natural stundards because in imperviousness to overeit from the discount of the preserve in the product of the preserve in the product of the product of

Low impact development can lower flood risk, replenish groundwater reserves, reduce urban heat island effect, lower building energy demands, protect water resources, smit erosion, and reduce stress on municipal sewer systems. There are many site-level practices used in LID, including biometention, green coofs, rain gardens, and permeable paverounts. LID can be applied to new development, redevelopment, or as retrofits to existing development, in both highly urban and rural settings.

The Connecticut Nonpoint Education for Municial Officials (NEMO) program created a Low Impact Development Artas to highlight innovative LID practices at the local and national levels. Here, you can find specific examples of LID projects near you, and contribute your own.

Project Phase & LID Review

per gradiente de 14 di juniore, qui moisprese primi havi in con 100 de se 100 de presenta de la companya del la companya de la companya del la companya de la companya del la companya de la companya del la

Californic (Che Villacies Novel (Che Statumer et Linto) y un Pifraggi. Public grand der entang superma defenda Antana ann anna anna lanca (Che Status)

54 left of E5 forms I visited in the part of the

45 out of 85 feature

Only Name to see a Distance of Augustan of LD publish for each Connected municipality invested. Olik on a cown to see the harms and number of policies futuals.

A common the process of the common particles and the common particles are processed to the first terms of the common particles are processed to th

Day have to set both to the map of 27 min reputition annual


Anallysis

What US hopper was most common in C17.

labber 20 sidhah wa woo dhisafeet o da wish his sider was bilana in 10 maana maa maa. Tha'ani while sama ne sama sidh

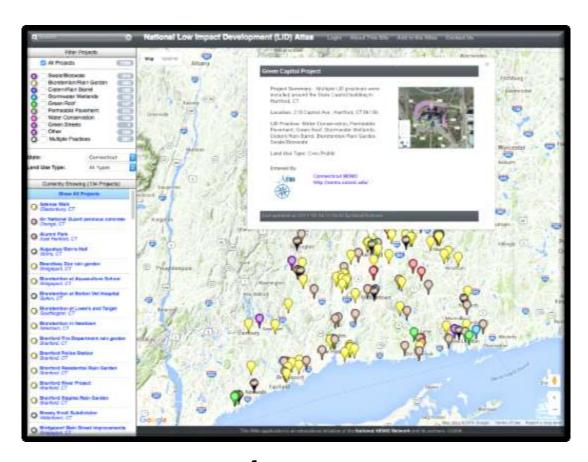


Why Bother?




Schlepping to town hall since 1991

Why Bother?



LID examples/awareness growing

Why Bother?



- Remove LID barriers in regs.
- Require LID as 1st option
- Reduce DCIA by 1% per year with retrofits

New MS4 general permit

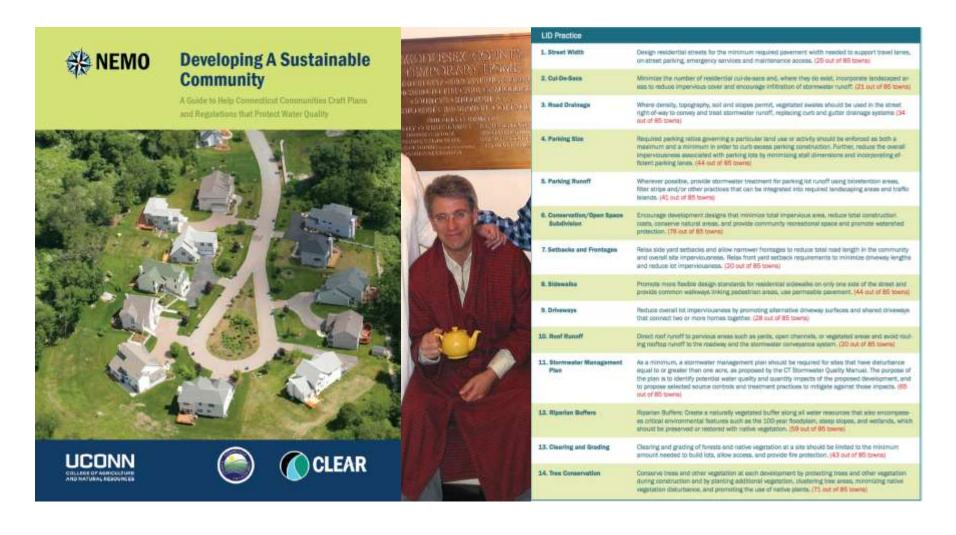
Today's Agenda:



- State of LID
 - regulations/policies
 - obstacles/barriers
- LID Forecast

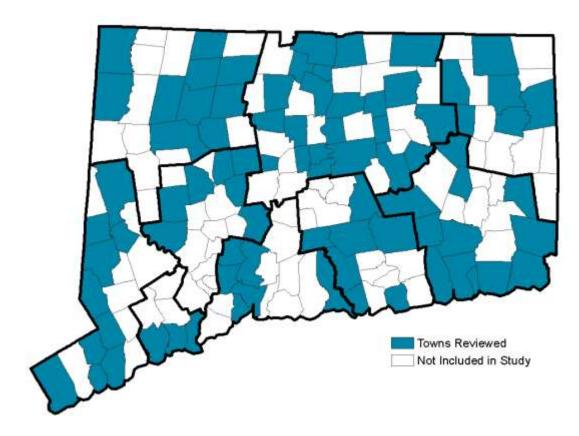


Step 1: Regulation Review



Selecting Towns

- not randomized
- towns we knew
- urban/suburban/rural
- median home price
- geographic distribution
- 9 "regions"



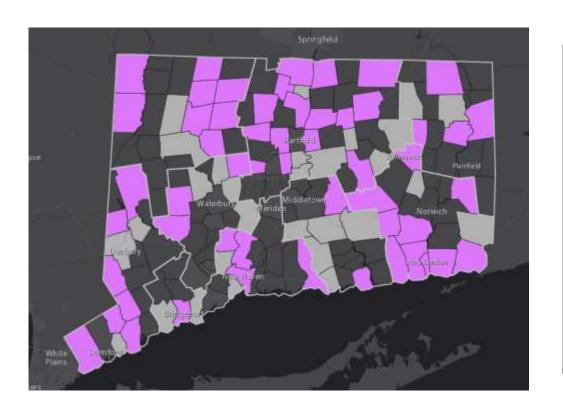
Interns are wonderful



Scoured town websites for:

- POCDs
- Zoning regulations
- Subdivision regulations
- Inland/wetlands regulations
- Stormwater plans/other

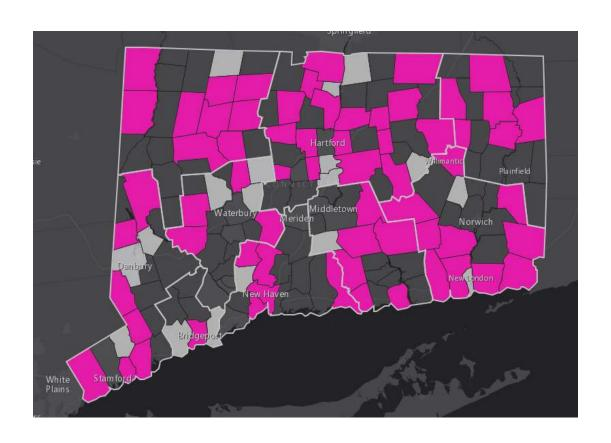
General Support for LID





54 of 85 towns **mention LID** in regs

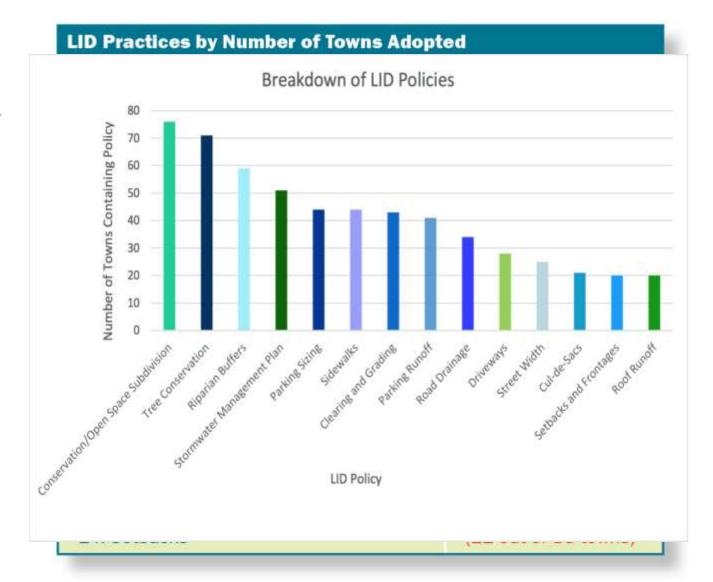
General Support for LID



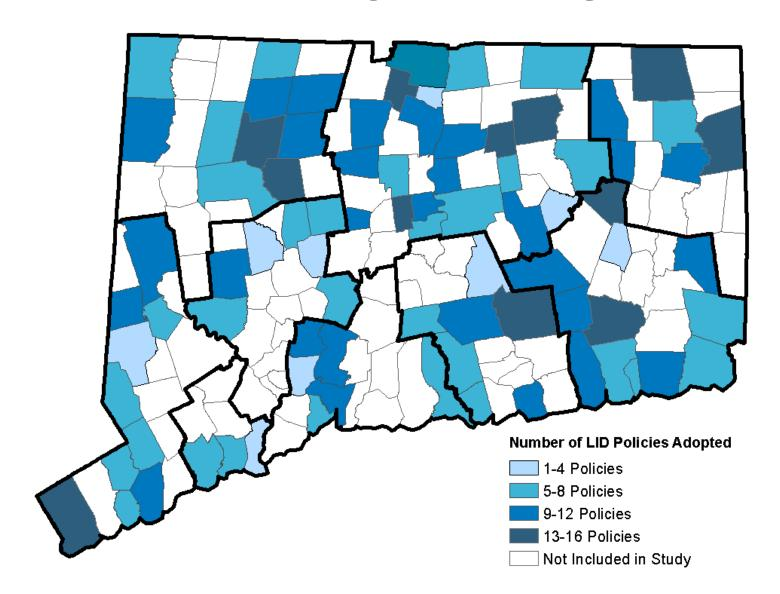


65 of 85 towns mention reducing impervious surfaces

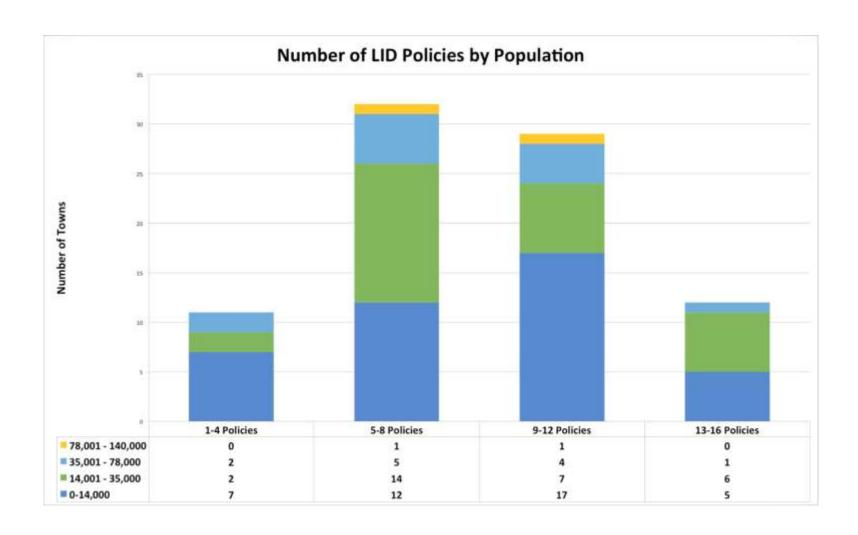
Specific Regulations



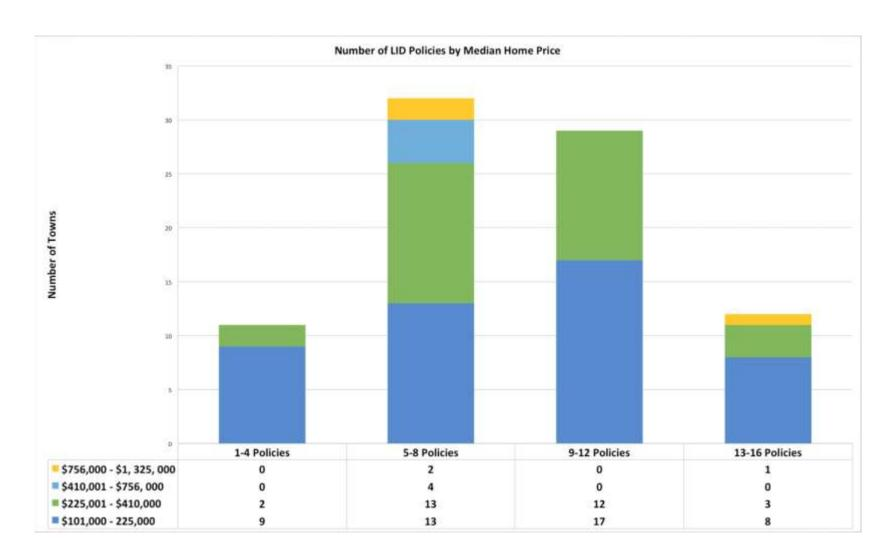
Policies Adopted by Town



Does size matter?



Does wealth matter?



Today's Agenda:



- State of LID
 - regulations/policies
 - obstacles/drivers
- LID Forecast





Step 2: Interviews



- 1. Does your community encourage/require the use of **low impact development or green infrastructure** to manage stormwater? If so, in what ways?
- 2. What are the **factors driving** your community to encourage or not encourage LID?
- 3. What are the **biggest obstacles** to implementing LID regulations or practices in your town?

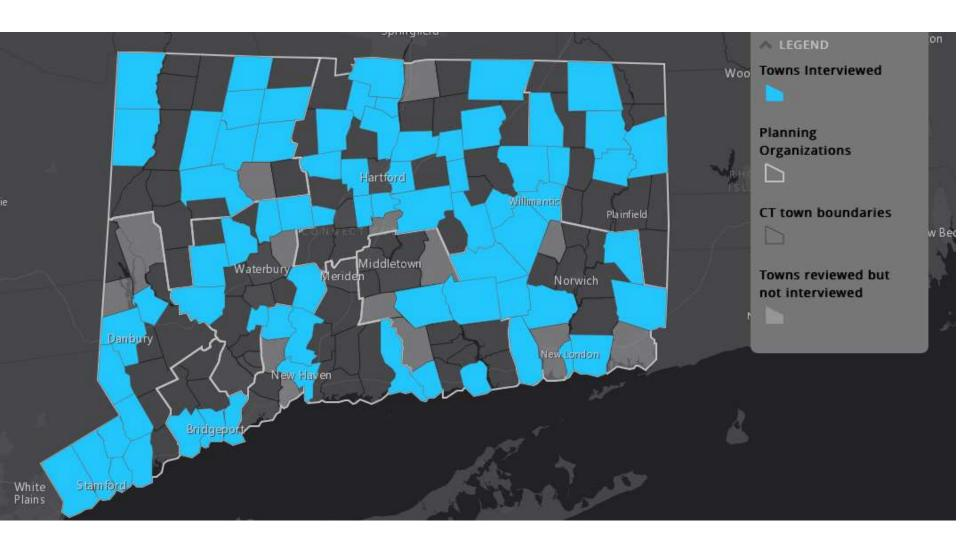
An aside about Terminology

LID vs green infrastructure

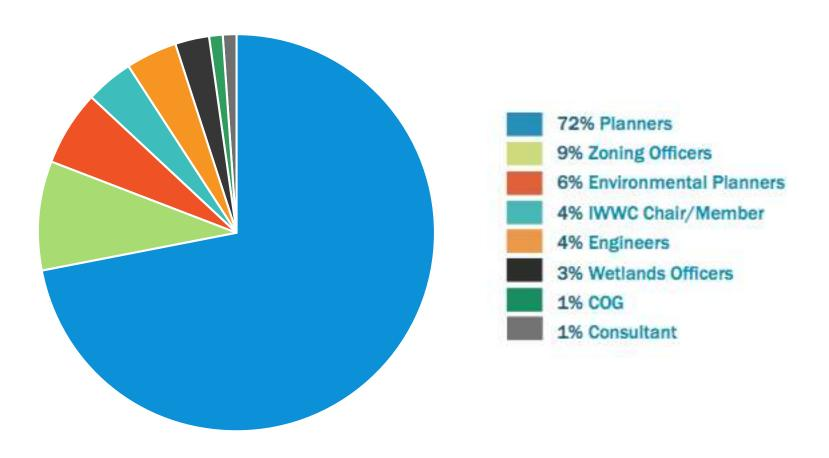


- Often used interchangeably
- Federal & state agencies using green infrastructure
- LID used at local level so we used LID

Who'd we talk to?

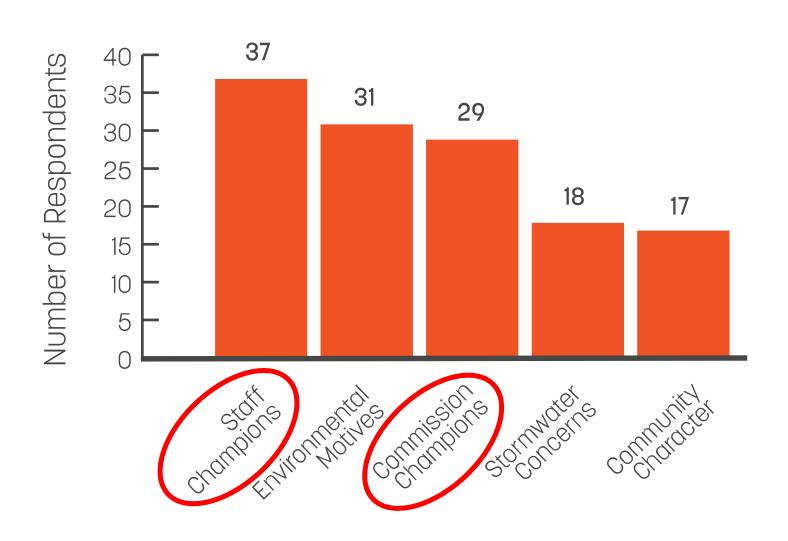


Who'd we talk to?

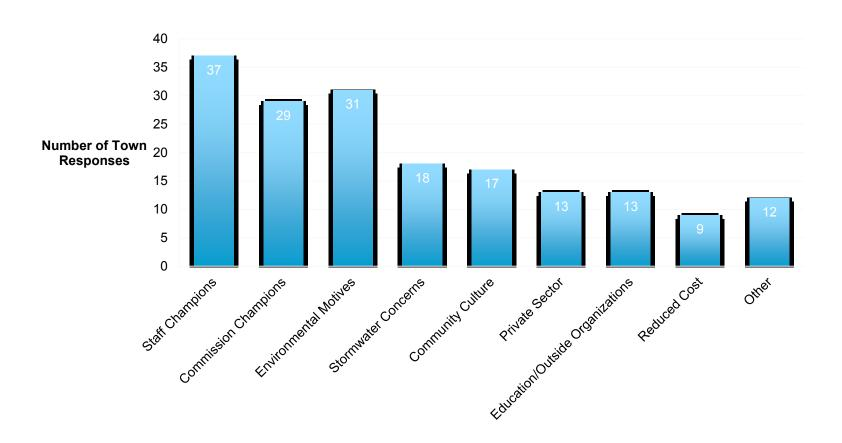


78 interviews over 2 months

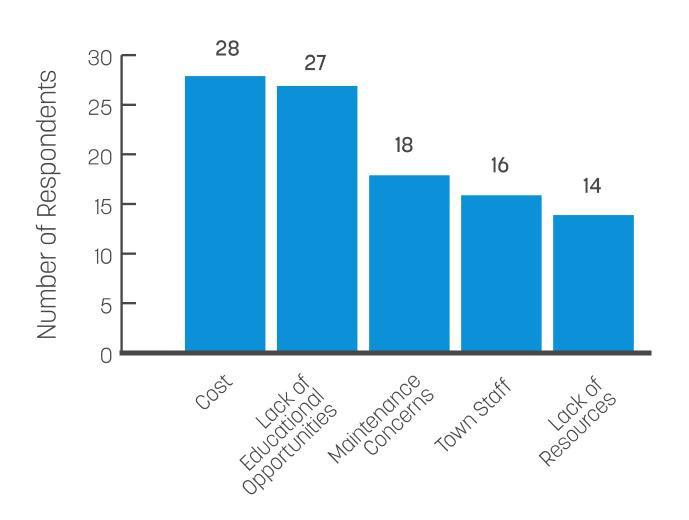
Top 5 LID Drivers

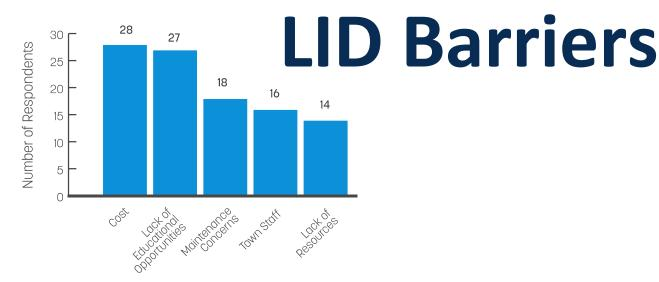


All LID Drivers



Top 5 LID Barriers

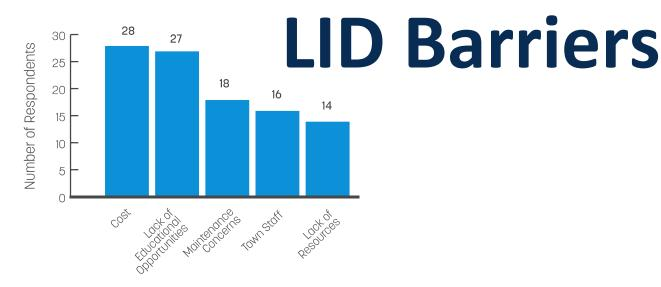




Cost: to developers/applicants, to town, to residents

Lack of ed: commissioners, community/homeowners, contractors, developers, nurseries, private engineers, town engineers, planners, staff

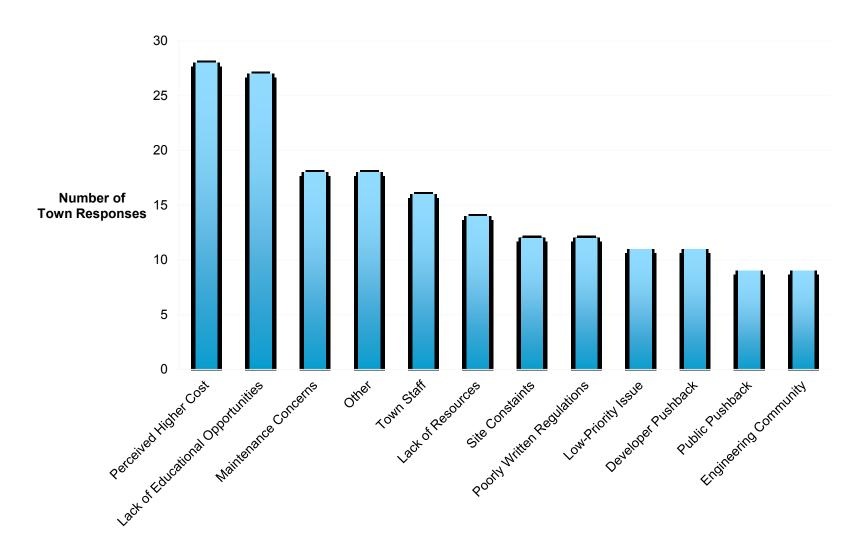
Maintenance: difficult to keep track of LID, maintenance concerns



Town staff: lack of coordination between planning and public works, planner, public safety (fire department, etc.), public works, town engineer

Lack of resources: lack of funding/resources, no in-house engineer, time constrains (Staff/Volunteers)

All LID Barriers



What it all means

- Education is still key finding champions & removing obstacles
- Many barriers are an education issue
- Maintenance challenge who is responsible?

State of LID StoryMap



http://s.uconn.edu/stateoflid

The state of the s

Today's Agenda:

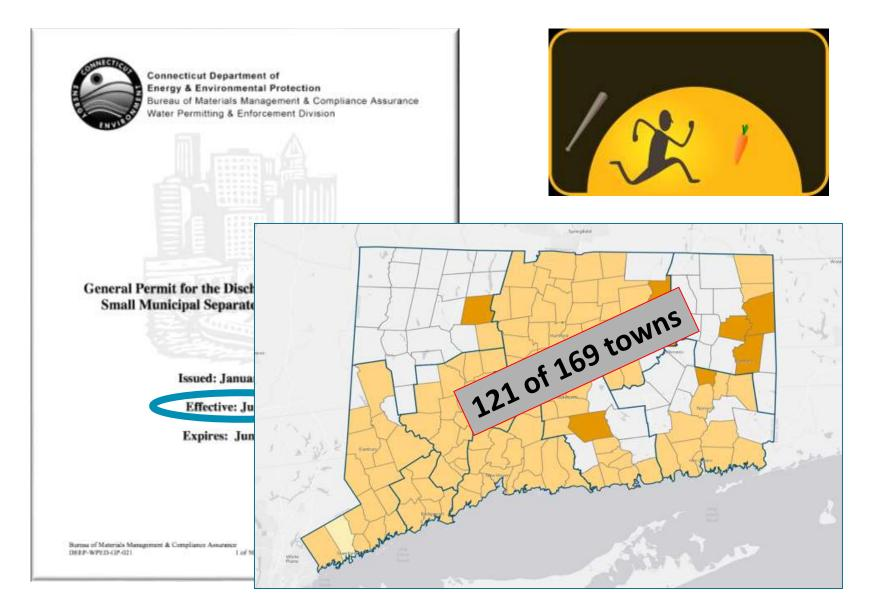


- State of LID
 - regulations/policies
 - obstacles/drivers
- LID Forecast





From carrots to sticks





Removing LID barriers

Towns must:



"identify and, where appropriate, reduce or eliminate existing local regulatory barriers to implementing LID and runoff reduction practices"



LID - 1st option

Towns must require that:



"a developer or contractor seeking the permittee's approval shall consider the use of low impact development ("LID") and runoff reduction site planning and development practices prior to the consideration of other practices"



Retrofit Program

Towns must:



- reduce directly connected impervious area (DCIA) by 2% by 2022
- develop a plan for meeting 2% goal
- track reductions & additions
- 5 year look back to 2012



Retention Standard

On sites greater than 1/2 acre towns must require:

New development

retain 1" on site

Redevelopment

- DCIA less than 40% 1" on site
- DCIA greater than 40% ½" on site

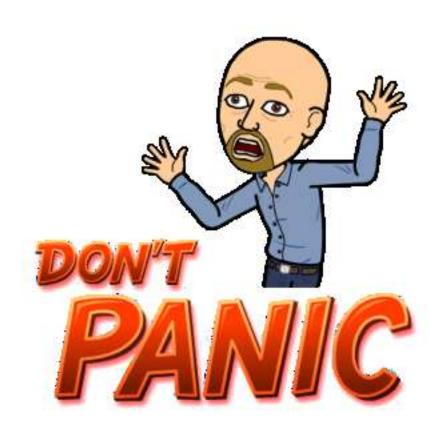
So...



So...



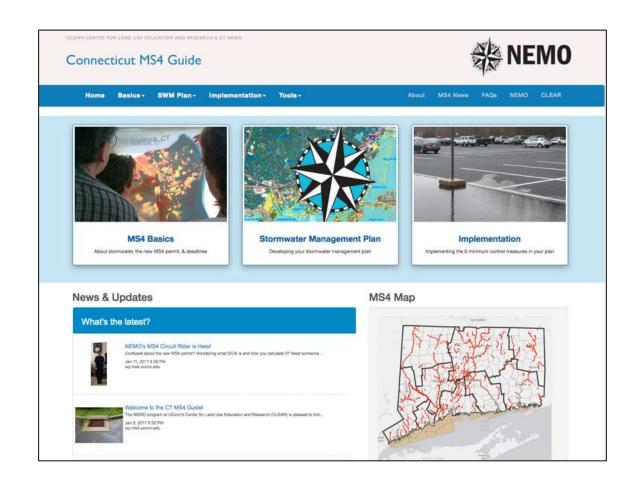
So . . .



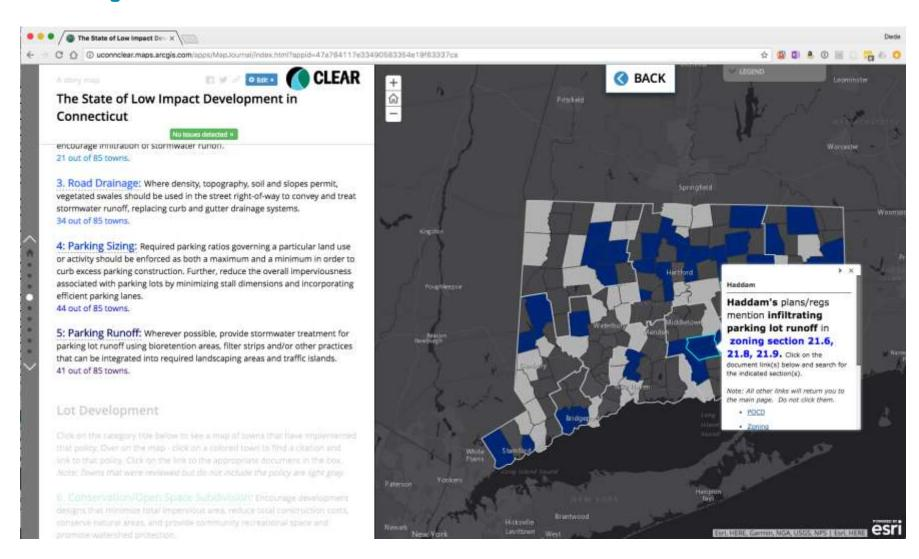


NEMO MS4 Support

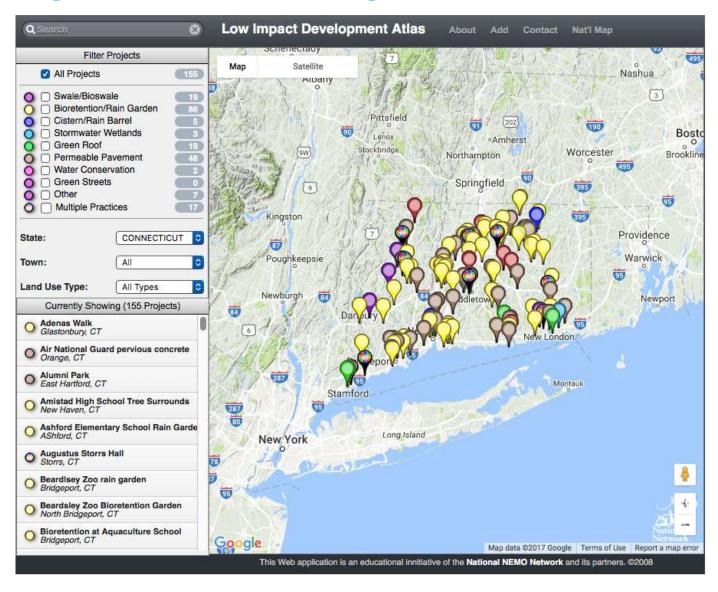
- circuit rider
- website
- workshops & webinars
- regulation/policy templates



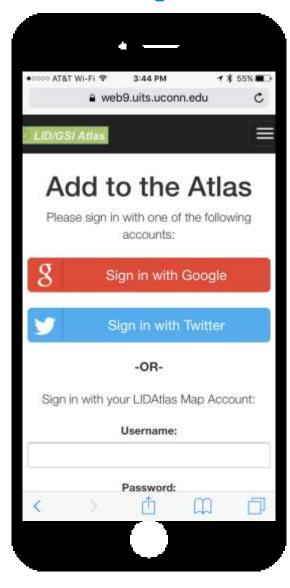
http://s.uconn.edu/stateoflid



http://lidmap.uconn.edu



http://lidmap.uconn.edu



Thanks

